OMAN ALONG THE COAST 1 / 21

OMAN ALONG THE COAST

15/01/2025 - 01/02/2025

An easy tour, but a true adventure to cross Oman from north to south along the coast: from Muscat to Salalah and beyond. Wild places, different landscapes and atmospheres throughout the itinerary, with a constant: the sea and the ocean...



Level 2	Quite easy tours with easy hikes (no more than 4 hours walking and 300m height difference). These tours might include swimming but no aquatic hike nor canyoning. There is always the option, for the participants who wish it, not to do the walk; when possible, an alternative program can be offered to them; otherwise, they will wait in a beautiful spot.
Length	19 Day
Length	18 Day
START	15/01/2025 @ 08:00 AM Meet in front of Naseem Hotel (Mutrah Corniche, Muscat) We might be able to pick up you directly from your hotel; just ask when booking
ENDS	01/02/2025 @ 08:00 PM
	We drop you at Salalah Beach Villa on last day, where you have a last night booked (with breakfast). We can organize you transfer to airport from there easily
\$\$\$	11 Nights in accomodations (hotel, guesthouse, lodge, etc)
微微微	7 Nights wild camping (with tents, thick mattrass, mats, dishes, cooking dear), comfortable (but with no toilets) with the assistance of vehicules. Usualy tarticipants pitch their tent by themselves while we set up the collective camp
Price per person	1350 OMR (3534 USD)
GROUP OF	3 To 8
Tour guided in	English
Guide	

OMAN ALONG THE COAST 2 / 21

Itinerary

Wadi Tiwi - Sur - Ras Al Had - Wahiba Desert - Masirah Island - White Desert - Ras Madrakah - Shuwaymiyah - Jebel Samhan - Salalah - Jebel Al Qamr



Nota sobre la transportacion del equipaje

We have vehicule pack while hiking.

We have vehicules; so luggages are always transported by car. You only have to carry day-pack while hiking.

About Desert

We usualy go for a hike of 3 to 5 hours in the morning. Heat and soft sand can make it a bit difficult. Late afternoon, we go for another walk around the camp from 1 to 2 hours.

When we move camp, a few participants can also do the stage by car.

On the other hand, the ones who want to walk more can go erlier in the afternoon and do a longer tour alone.

In the desert, we'll have 2 different camp sites for respectively 1, 1 nights.

On the camp, we set up a big tent (pictures below) to have shade at noon and to protect us in case of sandwind.









OMAN ALONG THE COAST 3 / 21

DAY 1

№ Wadi Tiwi

15/01/2025 - Lunch - Dinner

Transfer to Tiwi (1 hour 45 - 160 Km)

✓ Hike in Wadi Tiwi through gardens and water pools (6 hours)

A wonderfull valley, with a river and water pools, a huge palm grove streching along it on terraces, villages, and scenic mountain slopes. We spend there the whole day alterning walking and swim stop(s): several itineraries are possible for a nice full day walking not too difficult

- Level 2*
- Walking time : 2 to 4 hours
- Height differrence : +100m/-100m

Transfer to Tiwi (0 hour 45 - 15 Km)

Hotel facing the sea

A nice small hotel very well located, just before the village of Tiwi, in front of the sea, and at the entrance of Wadi Tiwi. The hotel has a swimming pool and a garden.

Standard Room

Modern and comfortable room with private bathroom. breakfast at the accomodation













OMAN ALONG THE COAST 4 / 21

DAY 2

✓ Visit of the city of Sur (2 hours)

16/01/2025

Breakfast - Lunch - Dinner

B Sur

Sur is a big city living quietly. It is built on the seashore and extends along a wonderful lagune. It was famous in the past for the naval construction. This traditional industry is declining but there is still one factory which produces wondeful traditional arabic dhows. We stop to visit it. We then walk up to a watch tower from which we have the best view over the city.

Transfer to Ras Al Jinz (1 hour - 50 Km)

✓ Swimming in Ras Al Jinz (2 hours)

On the coast around Ras Al Jinz the beaches are declared Natural Reserve to protect the green turtles which come there to lay eggs. They are forbidden at night, but we can enjoy them during the day. We can see there the holes lefts by the turtles, eaten eggs, and tracks of the turtles that have gne back to the sea at early morning. The beaches are there wonderful: long streches of white sand between cliffs. E enjoy a swim in the Indian Ocean and if we are lucky we might swim with the turtles....

✓ Nighttime turtle watching (2 hours)

Ras Al Had

Ras Al Had

The coast is here declared Natural Reserve to protect the numerous green turtles which lay eggs there. The visits are well organized and gathered on only 2 beaches; the other ones are forbidden in order not to disturb too much the turtles. The high season for turtles is in summer: in that time we can find up to 50 turtles laying eggs at the same time on the same beach. But they come all year long and you are almost sure that you will see some. You'll see turtles digging hole, laying eggs, covering eggs, and going back to the sea. You'll also see baby turtles getting out of the sand and heading to the sea...

🗗 🗗 🗗 Guesthouse or Hotel Apartment in Ras Al Had

Standard Room













OMAN ALONG THE COAST 5 / 21

DAY 3

17/01/2025

Breakfast - Lunch - Dinner

Transfer to Al Ashkharah (1 hour 30 - 100 Km)

✓ Stop in beduin coastal town (0 hour 30)

₽ Wahiba Desert

We stop to see the picturesque port.

Transfer to Ras Ar Ruays (1 hour 30 - 130 Km)

✓ Short walk on sanddunes on the coast (1 hour)

₽ Wahiba Desert

We stop for a walk in Ras Al Ruwais. Here sand dunes litterally overlook the sea, set on a sandstone basement (petrified sand) erroded by the sea and the wind to form original cliffs.

Transfer to the port to Masirah (0 hour 45 - 50 Km)

Transfer to Masirah Island's port (1 hour 30 - 25 Km)
Ferry crossing to Masirah Island

Masirah Hotel

Standard Room













OMAN ALONG THE COAST 6 / 21

DAY 4

Big a year Magingh Jaland (7 haves)

Breakfast - Lunch - Dinner

Discover Masirah Island (7 hours)

We spend the whole day on the island to discover by car and by foot the coast and the interior of the island.

🔊 🗗 🗗 Masirah Hotel

Standard Room

OMAN ALONG THE COAST 7/21

DAY 5

19/01/2025 Breakfast - Lunch - Dinner



Transfer to the port to Masirah (1 hour 30 - 25 Km)

Ferry crossing back to the mainland

Transfer to the white desert, among rocks and sand (2 hours - 143 Km)

Sunset between White desert and rocky hills (2 hours)

№ White Desert

We walk up a small plateau next to our camp. On the one side we perceive the white desert which we will cross the day after. On the other side, the sun sets on rocky hills.

- Level 1*
- Walking time : 1 to 2 hours

Camping in the desert

Varied landscape: sand dunes, rocky hills, and an accacia "forest" Individual camping tent











OMAN ALONG THE COAST 8 / 21

DAY 6

20/01/2025 Breakfast - Lunch - Dinner

✓ Walk across sand and rocks (3 hours)

₩ White Desert

We walk across rocky outcrops covered by sand in the surroundings of the White Desert. It is a wonderful place. The sand has different colours: sometimes cream, and sometimes red. And there is a small accacia forest which gives a touch of green to the landscape

- Level 2

- Walking time : 2 to 3 hours

Transfer to Khaluf's fishing village (1 hour - 60 Km)

✓ Stop in a beduin coastal village (1 hour)

₩ White Desert

This is a very picturesc fishing beduin village: feelings to be t the far end of the world where old 4WD cover with algaes and shells tow small boats coming back from fishing.

Transfer to the white desert, on the seaside (0 hour 20 - 20 Km)

At low tide, all the way can be done on the beach and we see thousands of birds.

✓ Swimming in the Indian Ocean (2 hours)

₩ White Desert

Hard to say if we are on the bech or in the desert, since the dunes arrive in the sea... Here endless beaches strech along the Indian Ocean. The bath is just great!

✓ Walk to see sunset in the white desert (2 hours)

₩ White Desert

We walk a little to enjoy the sunset light on this surrealistic landscape.

- Level 1*

- Walking time: 1 to 2 hours

Camping in the White desert, next to the sea

Unusual landscape : on one side we have pure white dunes, whereas on the other side we have the Indian Ocean... *Individual camping tent*













OMAN ALONG THE COAST 9 / 21

DAY 7

№ White Desert

21/01/2025

Day to Discover the White Desert (7 hours)

We spend a nice relaxing day on the beach bewteen the indian ocean and the white sand dunes: swimming in the indian Ocean, walk along the beach to see birds, and unbelievable walk across the white sand dunes...

- Walking time : 2 to 4 hours

Transfer to Al Duqm (1 hour 30 - 110 Km)

🗗 🗗 🗗 Ocean Hotel Appartments

Deluxe Suite













OMAN ALONG THE COAST 10 / 21

DAY 8

22/01/2025 Breakfast - Lunch - Dinner

Transfer to Ras Masdraka (1 hour - 100 Km)

✓ Hike on a wild coast towards Ras Madrakah (4 hours)

₽ Ras Madrakah

- . We first walk down a wonderful bowl along white limestone cliffs. We then walk on the beach (we can here have a nice swim in the Indian Ocean).
 - Level 2*
 - Walking time : 2 to 3 hours- Height differrence : +0m/-200m

Camping on the beach

We set up our camp on this wild coast, on a sandy white beach, surrounded by black rocks et bordered by the Indian Ocean...

Individual camping tent













OMAN ALONG THE COAST 11 / 21

DAY 9

23/01/2025

Breakfast - Lunch - Dinner

Transfer to the wild coast near Shuwaymiyah (3 hours 30 - 280 Km)

✓ Discover a very wild part of the coast (4 hours)

₽ Shuwaymiyah

Small limestone plateau dominate a wide bay with a serie of white sand beaches separated by rocky outcrops. A nice estuary is also there: it's a good place for spoting sea birds like flamingos, spoonbirds, or even ibis. After lunch under the shade, we pend the rest of the afternoon on the beach, in the ocean, or we can try to fish on the rocks.

- Level 2*
- Walking time : 0 to 1 hours


்டு ்டு Camping on the beach Camping













OMAN ALONG THE COAST 12 / 21

DAY 10

24/01/2025

Transfer to Shuwaymiyah (1 hour 30 - 100 Km)

✓ Short walk above Shuwaymiyah (1 hour)

№ Shuwaymiyah

We have a walk on the cliffs overlooking the wide bay of Shuwaymiyah

- Level 1*

- Walking time : 1 to 1 hours

Transfer to Wadi Before Hasik (1 hour 30 - 80 Km)

A superb scenic route on limestone plateau deeply cut by numerous wadis flowing to the ocean at the horizon. We stop several times to enjoy the landscape. We also cross the first valleys populated by frankincense trees (Boswelia Scra).

✓ Stop and short walk in athe estuary of a wadi (2 hours)

₽ Shuwaymiyah

The road goes down from the plateau and crosses a deep wadi. We stop at the bottom of the wadi and go explore this wild estuary with wild palm trees and birds. Beyond the water, we can see a white sandy beach, whhich is appealing. Unfortunately, there is no path to reach it... however, the place remains wonderful.

- Level 2*

- Walking time : 0 to 1 hours

Transfer to a beach a the foot of rocky hills and sand dunes (1 hour 30 - 80 Km)

We continue driving along the wide bay of Hasik. We stop at a touristic spot where springs come out of a cliff in front of the ocean. After Hasif, the coast is completely different: no more limestone but a wide veriety of ophiolitic rocks (rocks of the oceanic crust) with a huge variety of colors (from green to rose). The coast is very rocky but tiny white sand beaches are in many coves. We stop in several of them. It also happens to see dolphins near the coast.

✓ Short walk on the sand dune at sunset (1 hour)

₽ Jebel Samhan

We can walk from our camp to enjoy sunset on the sand dune which covers the mountain and faces the ocean.


- Level 2*

- Walking time : 0 to 1 hours

冷冷冷 Camping on the beach *Camping*













OMAN ALONG THE COAST 13 / 21

DAY 11

25/01/2025 Breakfast - Lunch - Dinner

✓ Quiet morning on the beach (2 hours)

In the morning, we take time to enjoy the beautiful place where we've spent the night: swimming in the ocean, and short walk on the beach, on the sand dune and to the little summit which overlooks us.

- Level 2*
- Walking time : 0 to 1 hours
- Transfer to a wadi on the slopes of Jebel Samhan (1 hour 40 Km)

✓ Discover of a wadi at the foot of Jebvel Samhan (3 hours)

₽ Jebel Samhan

A nice short walk at the foot of the cliffs of Jebel Samhan along a wadi which flows all year long (also during dry season), at an height of 500m. It's also the opportunity to discover the territory of the breeders of coows, goats, and camels.

- Level 2 & 3*
- Walking time : 1 to 2 hours- Height difference : +200m/-200m

🗗 🗗 🗗 Hotel Appartments

A standard hotel in a great location, facing the sea and near to the port **Standard Appartment**











OMAN ALONG THE COAST 14 / 21

DAY 12

26/01/2025

✓ Visit of Mirbat and Bin Ali Tomb (1 hour)

₽ Jebel Samhan

As we arrive in Mibat, we stop to have a ook at the tom of Muhamed Bin Ali Al Alawi, descendant of Ali, son-in-law of the prophet Muhamed. He came from Yemen opened a cornic school in Mirbat in the 12th century. We'll then have a round in the nice village of Mirbat

Transfer to the heights of Jebel Samhan (0 hour 45 - 60 Km)

✓ Walk Along the ridge of Jebel Samhan (4 hours)

₽ Jebel Samhan

We have a pleasant walk along the ridge of Jebel Samhan overlooking Mirbat's plain and the ocean. The cliffs down us catch and block clouds during the monsoon: the coastal slopes are wooded while the plateau on the top is dry; the contrast is syartling... This easy walk offers countinuously stunning views and gives us the opportunity to discover a particular ecosystem, at the limit of the clouds...

- Level 2*

- Walking time : 3 to 4 hours- Height difference : +500m/-150m

Transfer to Mirbat (0 hour 45 - 50 Km)

🗗 🗗 😝 Hotel Appartments

A standard hotel in a great location, facing the sea and near to the port **Standard Appartment**













OMAN ALONG THE COAST 15 / 21

DAY 13

27/01/2025

Transfer to Wadi Darbat (0 hour 30 - 30 Km)

✓ Short hike in Wadi Darbat (3 hours)

₽ Jebel Samhan

Wadi Darbat is one of the most famous wadis in Oman. During Khareef (between july and september, the monsoon time) it is a of the favourite place of omani tourists who come here to enjoy the greenry and nice river. We'll hike up the valley.

- Level 1*
- Walking time : 1 to 2 hours
- Transfer to the archeological site of Khor Ruri / Sumhuram (0 hour 15 15 Km)

✓ Visit of Khor Rori and Sumhuram ruins (1 hour 30)

₽ Salalah

Khor Ruri Wadi Darbat's estuary. Seabirds are numerous there. Above the estuary are the ruins of Sumhuram, that was an importanat port during the Antiquity. It was located at the far east of the kingdom of Hadramaut, zone of production of frankincense, resin taken from a tree that was once more valued than gold.

Transfer to Salalah (0 hour 30 - 45 Km)

We spend the night in this nice hotel. The hotel is located in Al Dhariz, facing the sea, and has a swimming pool.

Standard Non Sea-view room

breakfast at the accommodation













OMAN ALONG THE COAST 16 / 21

DAY 14

№ Salalah

₽ Salalah

₽ Salalah

28/01/2025 Breakfast - Lunch - Dinner

✓ Salalah Food Souq (1 hour)

Salalah food souq is worth a visit: it is very lively! We find there wondeful fishes, meat, vegetable, fruits, dates, and traditional medicines...

✓ Discover the fruits stalls of Salalah (1 hour)

Salalah is a modern city but still having many agricultural fields in the middle of the city. On the streets there are numerous salls selling the fruits produced here: coconuts, banana, papayas, sugar cane, etc...

✓ Visit of Al Baleed Archeological Site (1 hour)

This archeological site lies in the city of salalah, facing the sea. This city was previously known as Dhofar (which is now the name of the region). The area was inhabited since since 4000 years BC, but the remainings date from the 10th century AD. Its position made it an important port in the region. Next to the site is a museum with a hall about history and another about boats.

✓ Visit of Souq Al Husn (2 hours)

Al Husn Souq is Salalah popula

Al Husn Souq is Salalah popular market. It is above all famous for the sale of frankincense, perfumes, and omani shawls. It is for the moment under renovation und therefore limited in size.

🗗 🧗 🗗 Hotel at the beach

We spend the night in this nice hotel. The hotel is located in Al Dhariz, facing the sea, and has a swimming pool.

Standard Non Sea-view room













OMAN ALONG THE COAST 17 / 21

DAY 15

29/01/2025

Transfer to wild beaches in Jebel Al Qamr (1 hour - 70 Km)

✓ Short walk on the coast (3 hours)

₽ Jebel Al Qamr

We have a short walk in a rocky blockfield facing the sea. Some clocks have very strange forms and some of them even have trees growing on them... The see is beautiful. Here, we are below the clouds during the moonson, which make the best climate for frankincense trees (Boswelia Sacra) and Desert Roses (adenium obesum). Finally we reach a nice sandy beach.

- Level 1*
- Walking time : 1 to 2 hours

✓ Swimming on a white sandy beach (2 hours)

₽ Jebel Al Qamr

We enjoy a swim in the indian ocean on one of the numerous beaches of the bay.

Camping on the beach

We camp on a splendid sandy white beach Individual camping tent













OMAN ALONG THE COAST 18 / 21

DAY 16

30/01/2025 Breakfast - Lunch - Dinner

✓ Short hike along the coast (3 hours)

₽ Jebel Al Qamr

We start walking where the tracck ends and head to a wonderful beach. On a good path we follow the coast until a small valley where frankincense trees grow next to the sea. We come back the same way and enjoy a swim before getting to the cars.

- Level 2*
- Walking time : 1 to 2 hours
- Transfer to the viewpoint (1 hour 40 Km)

✓ View Point (0 hour 15)

₽ Jebel Al Qamr

We stop at a view point : we are 1000m high and down the cliffs is the sea. During moonson time the clouds hit the cliffs which get lush green.

Transfer to the heights of Jebel Al Qamr (0 hour 20 - 20 Km)

✓ Short walk on the top (2 hours)

₽ Jebel Al Qamr

We walk on a nice trail used mainly by cows and camels going grazing. We are around 1000m high and overlook the sea. The landscape is bucolic with grazing lands, high trees, and numerous birds...

- Level 1*
- Walking time: 1 to 2 hours

Camping in the high grazing lands

We camp about 1000m high in the middle of the grazinglands and with views over the sea *Individual camping tent*













OMAN ALONG THE COAST 19 / 21

DAY 17

31/01/2025

Breakfast - Lunch - Dinner

Transfer to Dhalkut (1 hour - 60 Km)

✓ Discover the westernmost coast of Oman (3 hours)

₽ Jebel Al Qamr


On our way to Dhalkut, last big village before the Yemeni border, we use tracks to go down from the mountain and reach a beatiful coast and small villages like Rakhyut and Al Hautah. Here, the mountain slopes are the more wooded in Oman. It's a little visited region but of big interest.

- Level 2

- Walking time : 1 to 2 hours - Height differrence : +100m/-100m

Simple hotel

Standard Room



OMAN ALONG THE COAST 20 / 21

DAY 18

01/02/2025

Breakfast - Lunch - Dinner

✓ Boat trip to a wild estuary (3 hours)

₽ Jebel Al Qamr

We leave from the port on a fisherman's boat. The coast seen from the boat is very nice and wild: wooded mountain slopes, cliffs, and several tiny coves... We land on a long beach and walk in the estuary to discover freh water pools, giant trees, wild palm trees, many birds, sometimes also camels and cows grazing, archeological ruins, and even stone paintings! We enjoy this idyllic place and come back by boat

Transfer to Salalah (3 hours - 170 Km)

🗗 🗗 🗗 Hotel at the beach

We spend the night in this nice hotel. The hotel is located in Al Dhariz, facing the sea, and has a swimming pool.

Standard Direct Sea-view room

breakfast at the accomodation














OMAN ALONG THE COAST 21 / 21

	1	Difficulty level Hiking & Easy Walking
Level 1		No difficulty. Easy and short walks. Apporpriate for anyone walking occasionaly
Level 2		Easy hikes with elevation gain of less than 300 meters with no big terrain difficulty
Level 3		Hikes with an elevation gain from 300 to 800 meters. Appropriate for those who are used to walk in the mountain. The hikes mentioned Level 3 with a lesser elevation gain present terrain difficulties
Level 4		Hikes with an elevation gain from 800 to 1100 meters. For fit mountain hikers
Level 5		Long hikes with an elevation gain of more than 1000 meters and may require scrambling or easy climbing in some parts of the trail